
# USING B-IBI TO IDENTIFY PUGET SOUND WATERSHEDS FOR RESTORATION AND PROTECTION

Jo Wilhelm (Project Manager), Debra Bouchard, Chris Gregersen, Chris Knutson, Kate Macneale





Funded by EPA federal pass through funds via WA Dept. of Ecology as part of the PSP Action Agenda: Ecosystem Restoration and Protection Project



# **B-IBI: PSP Vital Sign Indicator**



# **PSP Ecosystem Recovery Targets**

#### Freshwater Quality B-IBI Targets by 2020:

- PROTECTION All stream drainage areas retain "excellent"
- RESTORATION 30 basins improve from "fair" to "good"





#### **PugetSoundPartnership**


# **PSP Report Card**

### **PugetSoundPartnership**

LEADING PUGET SOUND RECOVERY

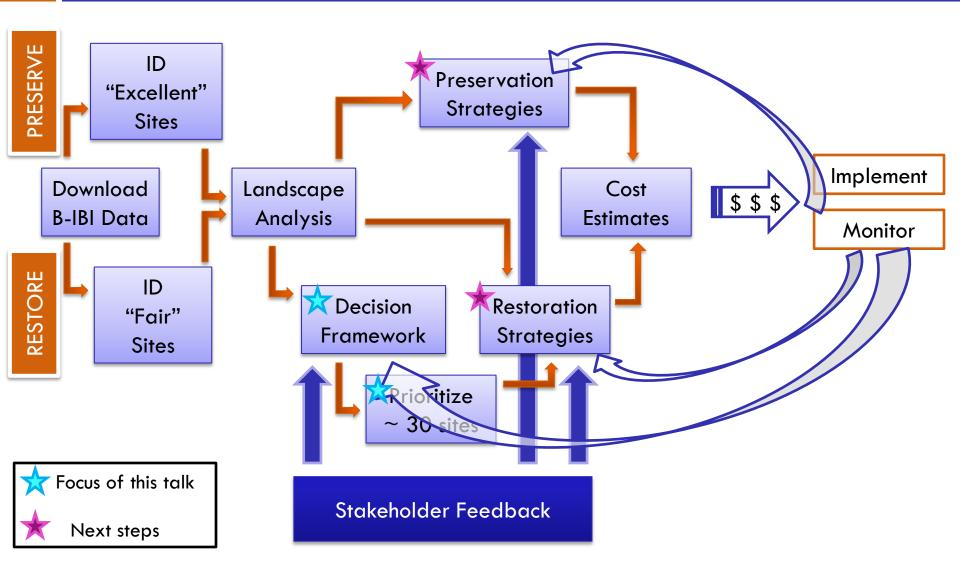
- On the ground progress towards targets: none
- Currently no funding for restoration & protection implementation or effectiveness monitoring

Funding for King Co. to prioritize basins & develop strategies (this project)

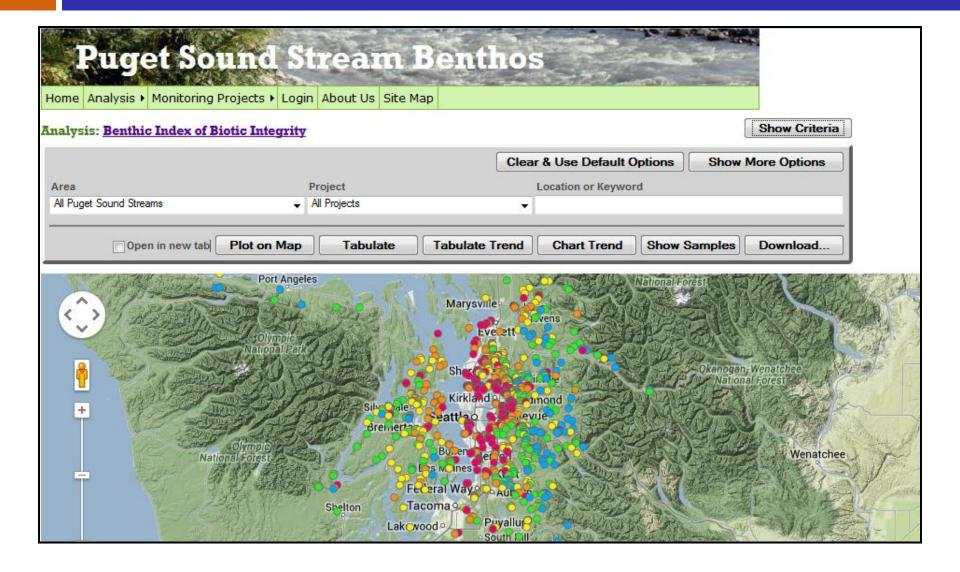


# Limits and Opportunities

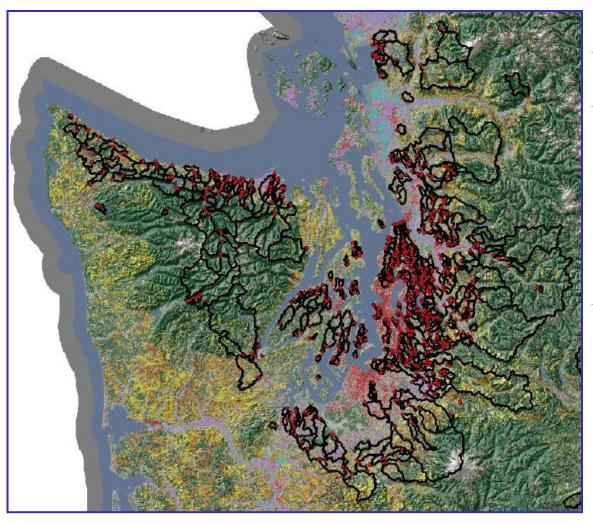
- Framework vs. opportunistic, single site action
- \*\*Thoughtful, practical approach
  - \*\*Widely available data
  - Simple, transparent, updatable
- Not fish focused
  - Restoration benefiting fish likely to benefit bugs
  - Potential to leverage additional support if there are fish recovery goals for prioritized watersheds



# Download B-IBI Data: www.pugetsoundstreambenthos.org



# Landscape Analysis



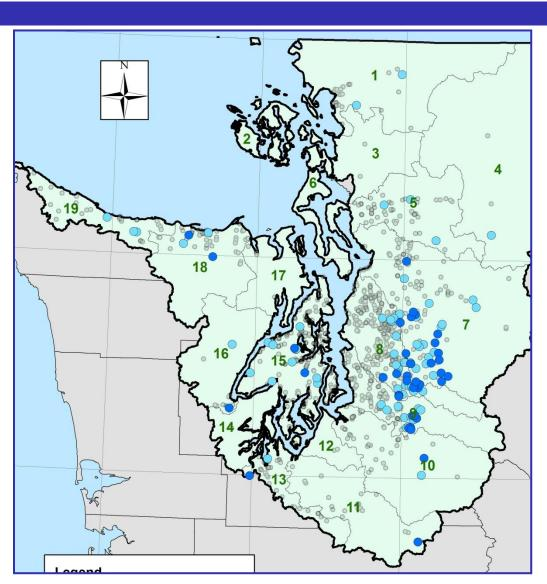
- Masin delineation
- Scale
  - Watershed
  - Local (1km)
  - Buffer (90-m)
- Metrics
  - Landcover
  - **Geology**
  - Site characteristics

Thanks Peter Leinenbach (EPA)!

# "Excellent" Sites ( $\geq$ 42) = Protection

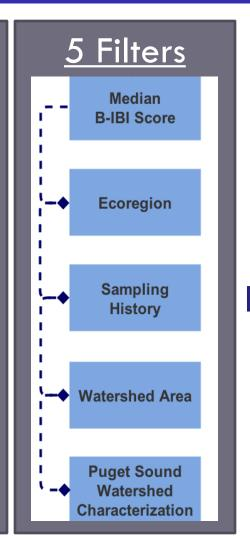
#### "Excellent" scores

- ≥ 46
- $\ge 42 \text{ and } < 46$
- \*121 sites scored "excellent" at least once
- **35** sites had a median "excellent" score
- **33** sites averaged "excellent"



### Restoration Decision Framework

## **Filtering** Applied first. Criteria used to reduce number of sites considered. < Fair Omit Median 439 sites "Fair" > Fair Omit



#### Ranking

Applied after filtering.
Rank orders each site
so that the sites can be
prioritized.

	<b>Biotic Potential</b>	
Site	Rank	
Site D	1	
Site X	2	
Site A	3	
Site C	4	
Site W	5	

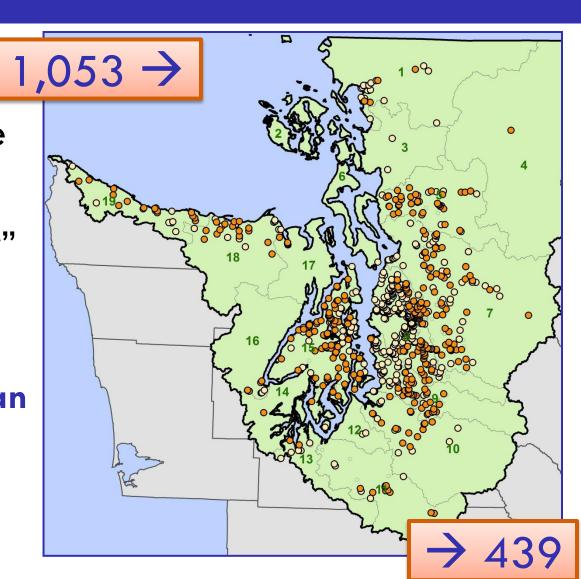
# "Fair" Sites (28-36) = Restoration

"Fair" median

"Fair" at least once

**648** sites scored "fair" at least once

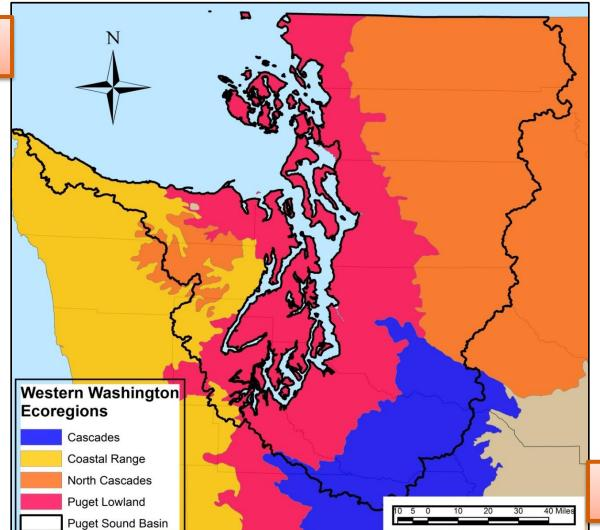
\*\*439 sites with median "fair" scores



# Filtering: Ecoregion

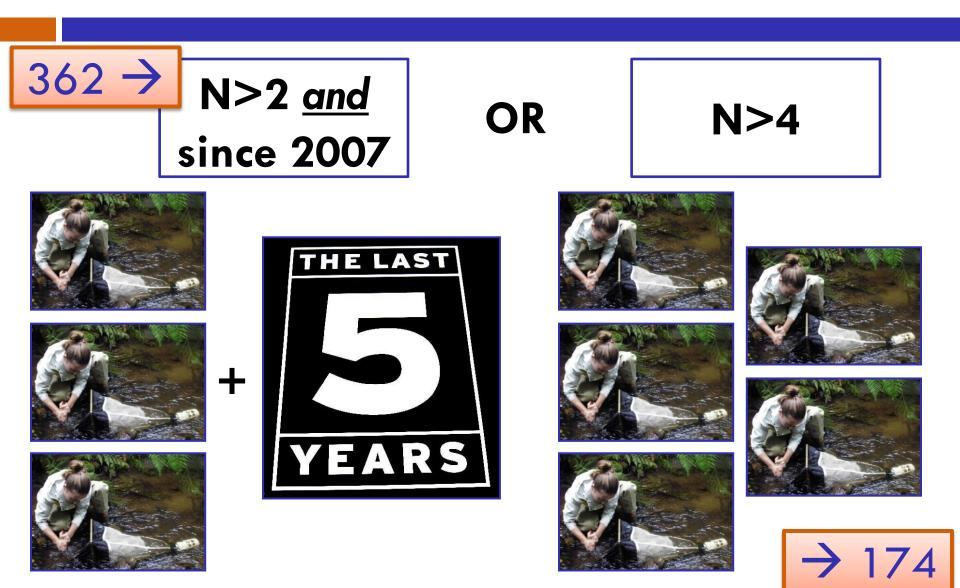






→ 362

# Filtering: Sampling History



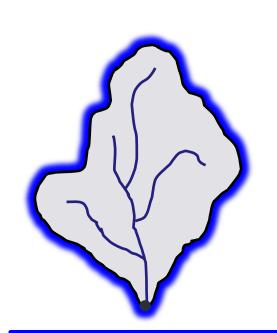
# Filtering: Watershed Area

174 <del>></del>



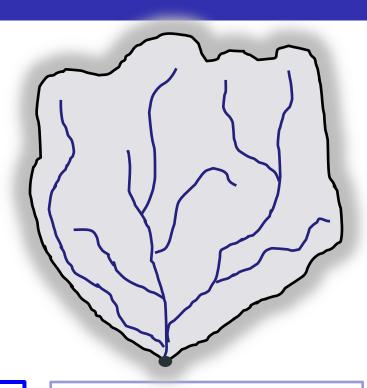
<200 Acres:

Too Small



200-3000 Acres:

Just Right

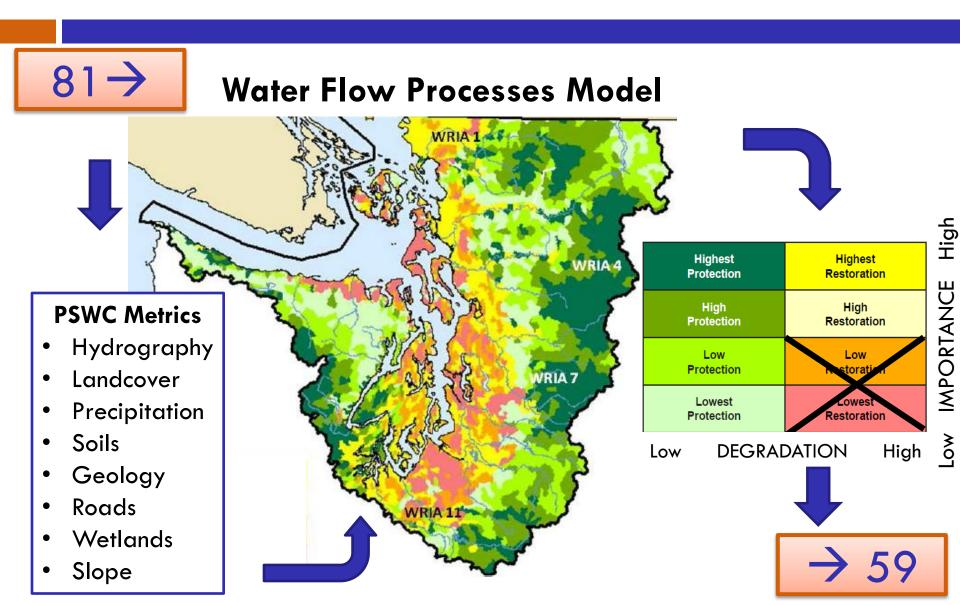


>3000 Acres:

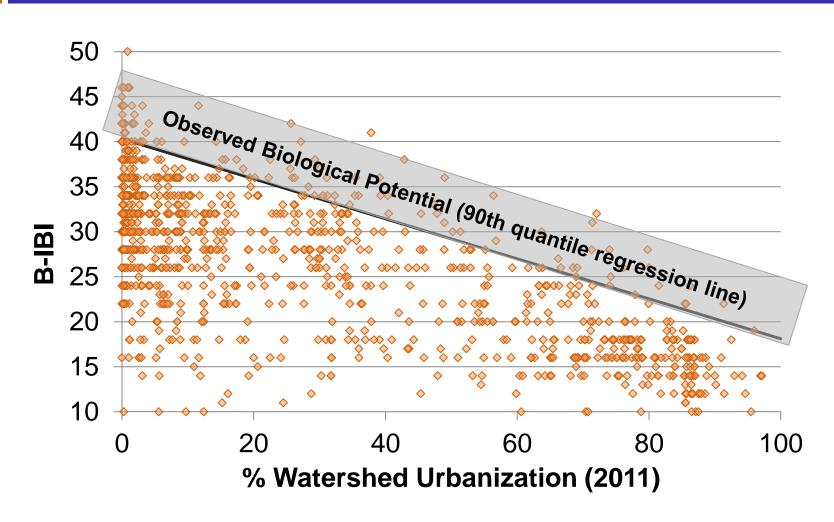
Too Big

 $\rightarrow$  81

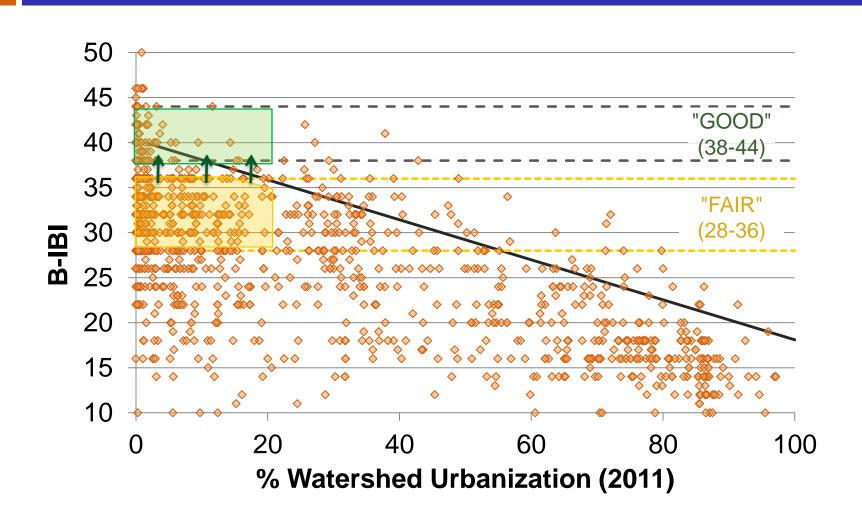
## Filtering: PS Watershed Characterization



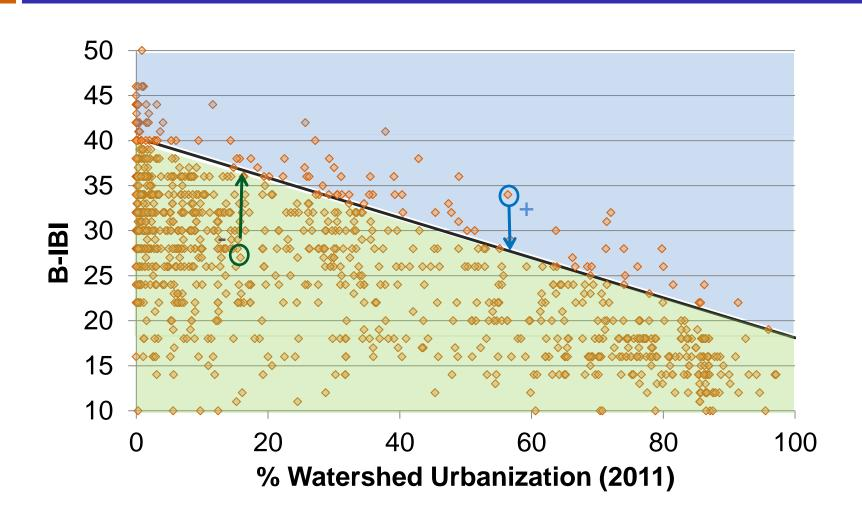
# Ranking: Biological Potential



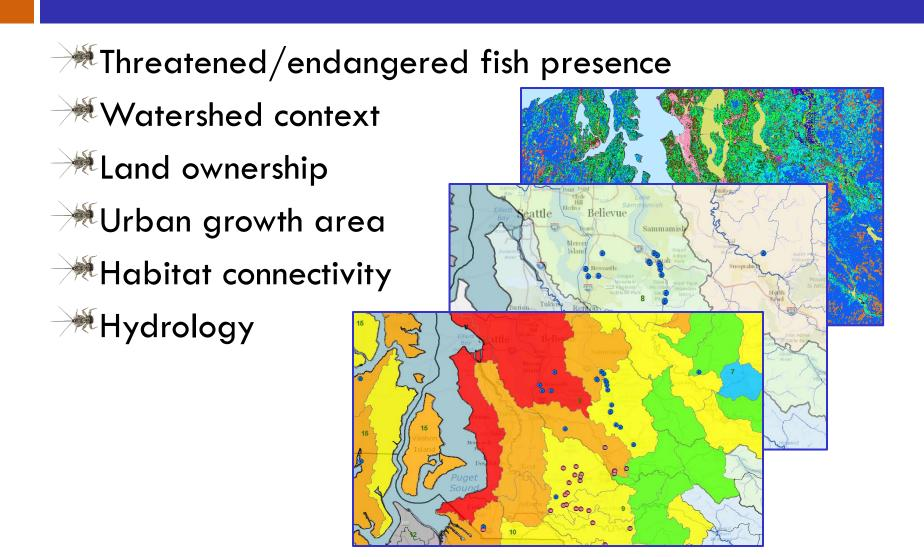
# Ranking: Biological Potential



# Ranking: Biological Potential



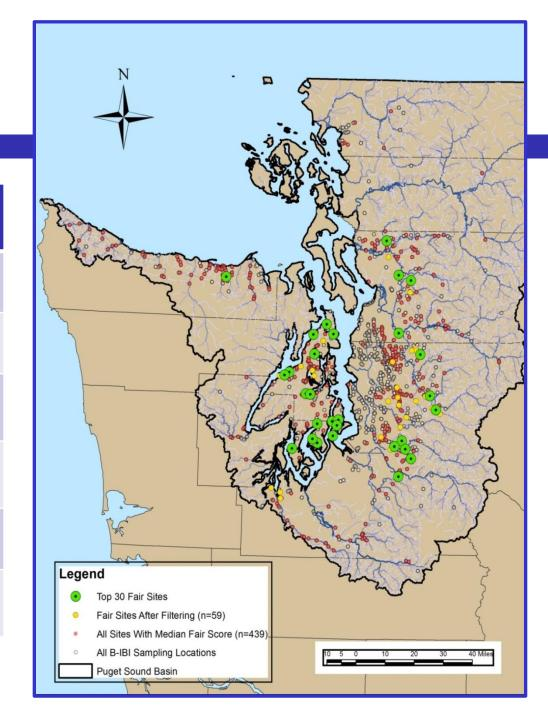
## Other Criteria Considered



All Sites Recap: **CRITERIA** 1053 Median < "Fair" "Fair" > "Fair" 502 439 112 **B-IBI Score** North Coastal Cascades **Puget Lowland Ecoregion** Cascades Range 21 362 26 30 Sampling N>2, >2007 N<5, <2007 N>4 N<3 165 23 164 10 **History** 174 200-3000 Acres <200 Acres >3000 Acres **Watershed Area** 17 81 76 **Puget Sound** Protect/Restore Development **Watershed** 59 22 Characterization Rank Using **PRIORITIZE Biological Potential** 

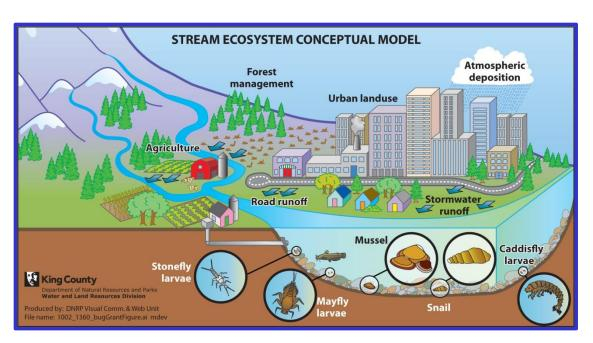
# Top 30 sites

WRIA #	WRIA Name	Sites in Top 30
5	Stillaguamish	1
7	Snohomish	6
9	Duwamish- Green	9
10	Puyallup- White	1
15	Kitsap	12
18	Elwha- Dungeness	1



# Next Steps

- Outreach to local experts who know the basins
- MIdentify key basin stressors
  - Puget Sound watershed characterization
  - → Biological potential (metrics)
  - \*\*Aerial photos
  - Landscape data



# Next Steps: Restoration

#### What is Feasible? Effective?

- \*\*Habitat improvements
- Riparian plantings
- Stormwater retrofits
- Agriculture BMPs
- \*\*Education/outreach
- Legislation
- Incentives
- Seeding inverts...






# Next Steps: Preservation

# Strategies to preserve excellent sites

- Land purchase
- Conservation easements
- Development rights





## Project Web Page:

http://pugetsoundstreambenthos.org/Projects/Restoration-Priorities-2014.aspx

### **Puget Sound Stream Benthos**

Home Analysis ▶ Monitoring Projects ▶ Login About Us Site Map

#### **Restoration Priorities**

Strategies for Preserving and Restoring Small Puget Sound Drainages

#### **Background**

In fall 2013 the King County Water and Land Resources Division finalized a two year interagency agreement with the Washington State

Department of Ecology funded by Environmental Protection Agency pass through funds as part of the Puget Sound Action Agenda Ecosystem and Protection Project. The purpose of this project is to develop strategies and cost estimates for preserving all Puget Sound drainages with

"excellent" benthic index of biotic integrity (B-IBI) scores ecosystem recovery targets. This project is intended to a managing urban runoff at the basin and watershed scale.

This project relies on existing data and does not include from the Puget Sound Stream Benthos website and sites be identified. A geospatial analysis will be done to deline including land cover and geology in addition to site chara

King County staff working with the Puget Sound Watersh with "fair" scores and prioritize 30 sites for the developm stakeholders. Once the 30 sites are prioritized, planning activities on a general cost per unit of activity - such as I individual restoration projects will not be developed.

King County will also develop strategies for preserving be purchase, conservation easement purchase, and transfe

#### **Documents and Presentations**

Deliverable for Task 2: Geospatial Analysis, Chris Gregersen, Jo Wilhelm, Chris Knutson

Quality Assurance Project Plan (QAPP), Jo Wilhelm, Chris Gregersen

Signed Interagency Agreement (C1300210), WA Dept of Ecology, King County WLRD

#### Puget Sound B-IBI Advisory Group Meeting [hide]

February 2014, Seattle, WA

Prioritizing Stream Preservation & Restoration Based on B-IBI, Jo Wilhelm

#### PSP Science-Policy Workshop [hide]

December 2013, Seattle, WA

Implementation Strategies: Freshwater Insect Recovery Target, Jo Wilhelm

#### NW Biological Assessment Workgroup Meeting [hide]

November 2013, Astoria, OR

Using B-IBI to Set Restoration Targets for Puget Sound Watersheds, Jo Wilhelm, Leska Fore

## Acknowledgements







## King County:

Gino Lucchetti, Kate O'Laughlin, Jim Simmonds, Kerry Thrasher

#### GIS:

Peter Leinenbach (EPA), Ken Rauscher (King County)

#### PS Watershed Characterization:

Ecology: Colin Hume, Susan Grigsby, Stephen Stanley, Kelly Slattery WDFW: George Wilhere

#### Ecology (Project Administration):

Doug Howie, Tom Gries, Kim Harper, Kirsten Weinmeister





